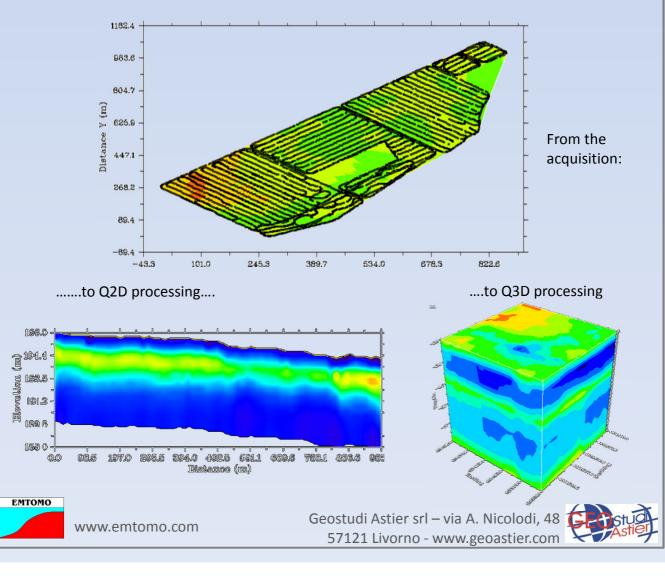
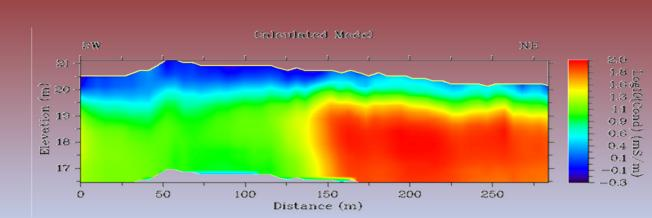
NEW EMTOMO EM4Soil software designed for FDEM data inversion Suitable for DualEM, GEONICS, GEM2, GSSI EMP400 Profiler. EM4Soil is a modular software including:

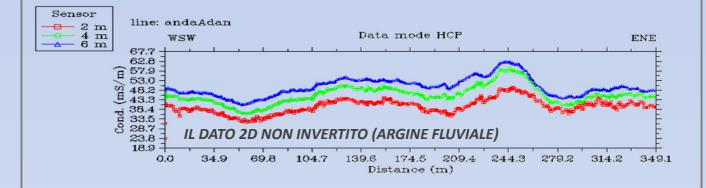
- Inversion algorithm 1D for EM vertical measurements (EM soundings)
- Inversion algorithm 1D Laterally Constrained (or quasi 2d -Q2D) for measures along 1d profiles
- Inversion algorithm *Spatially Constrained* (or quasi 3D Q3D) for measurements along parallel profiles.
- *Export* option as .xyz format for data visualization by other software for geostatistic analysis

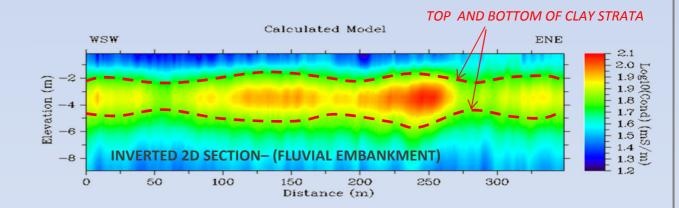
IT IS NOW POSSIBLE NOW TO GET THE INFORMATION ABOUT DEPTH OF ANOMALIES





ALTITUDE OF COLLECTED DATA POINT CAN BE INSERTED MANNUALLY OR BY GPS)





DIFFERENT POSSIBILITIES OF INVERTED DATA VISUALIZATION

